U.S. DEPARTMENT OF ENERGY OFFICE OF CIVILIAN RADIOACTIVE WASTE MANAGEMENT

PRESENTATION TO
THE NUCLEAR WASTE TECHNICAL REVIEW BOARD

SUBJECT: CALICO HILLS RISK/BENEFIT

ANALYSIS - DESCRIPTION OF

NEEDED INFORMATION AND

ALTERNATE STRATEGIES

PRESENTER: DAVID C. DOBSON

PRESENTER'S TITLE

AND ORGANIZATION: CHIEF, REGULATORY INTERACTIONS BRANCH

YUCCA MOUNTAIN PROJECT OFFICE

U.S. DEPARTMENT OF ENERGY

PRESENTER'S

TELEPHONE NUMBER: (702) 794-7940

JULY 24-25, 1990

U.S. DEPARTMENT OF ENERGY OFFICE OF CIVILIAN RADIOACTIVE WASTE MANAGEMENT

PRESENTATION TO
THE NUCLEAR WASTE TECHNICAL REVIEW BOARD

SUBJECT: CALICO HILLS RISK/BENEFIT

ANALYSIS - DESCRIPTION OF

NEEDED INFORMATION AND

ALTERNATE STRATEGIES

PRESENTER: DAVID C. DOBSON

PRESENTER'S TITLE

AND ORGANIZATION: CHIEF, REGULATORY INTERACTIONS BRANCH

YUCCA MOUNTAIN PROJECT OFFICE

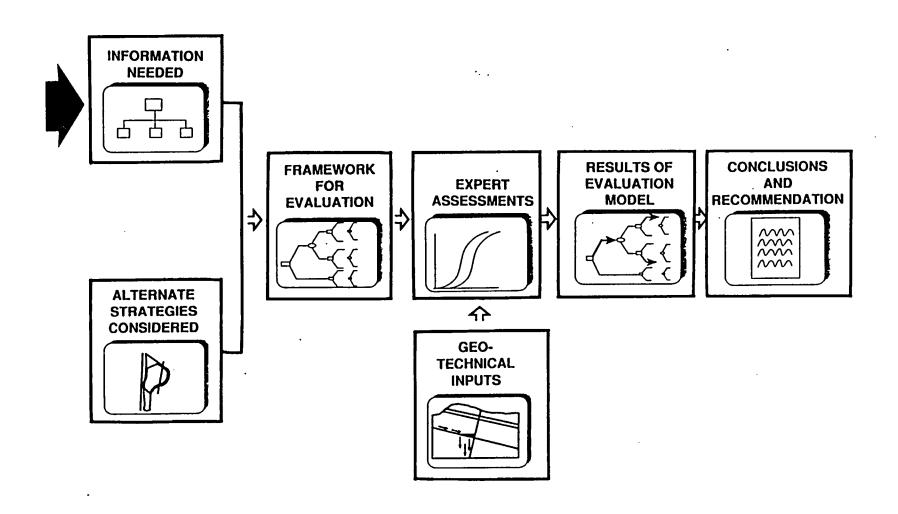
U.S. DEPARTMENT OF ENERGY

PRESENTER'S

TELEPHONE NUMBER: (702) 794-7940

JULY 24-25, 1990

STRUCTURE OF THE CALICO HILLS RISK/BENEFIT PRESENTATION





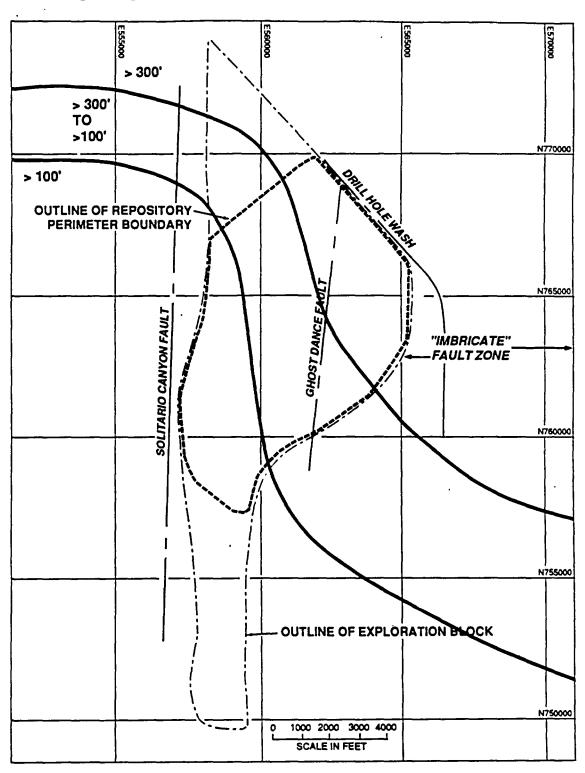
DEFINITION OF INFORMATION NEEDS

- A SUBPANEL OF THE TASK GROUP WAS FORMED TO DEFINE INFORMATION NEEDS FROM THE CALICO HILLS NONWELDED (CHn) HYDROGEOLOGIC UNIT CONSIDERING:
 - TYPES OF INFORMATION NEEDS (PARAMETERS)
 - LOCATIONS OF INFORMATION NEEDS (MATRIX vs FAULT ZONES)
 - SPATIAL CORRELATION OF INFORMATION NEEDS

INFORMATION NEEDS (TECHNICAL EVALUATION WORKSHEET)

	To the second se	THE STATE OF THE S	THE STATE OF THE S	A STATE OF S	TO TO TO THE PARTY OF THE PARTY	Man de la company de la compan	Market Hard Constitution of the Constitution o	THE THE PARTY OF T
PARAMETER VALUES: MEAN, STANDARD DEVIATION FOR INDIVIDUAL UNITS								
HORIZONTAL SPATIAL PARAMETER DISTRIBUTION VERTICAL								
DIRECTIONAL PARAMETER VARIABILITY			·					
REPRESENTATIVENESS OF INFORMATION								
CORRELATIONS BETWEEN/ AMONG PARAMETERS								

SCHEMATIC MAP OF PROPOSED REPOSITORY AREA SHOWING STRUCTURAL FEATURES AND THICKNESS OF ZEOLITIZED CALICO HILLS UNIT



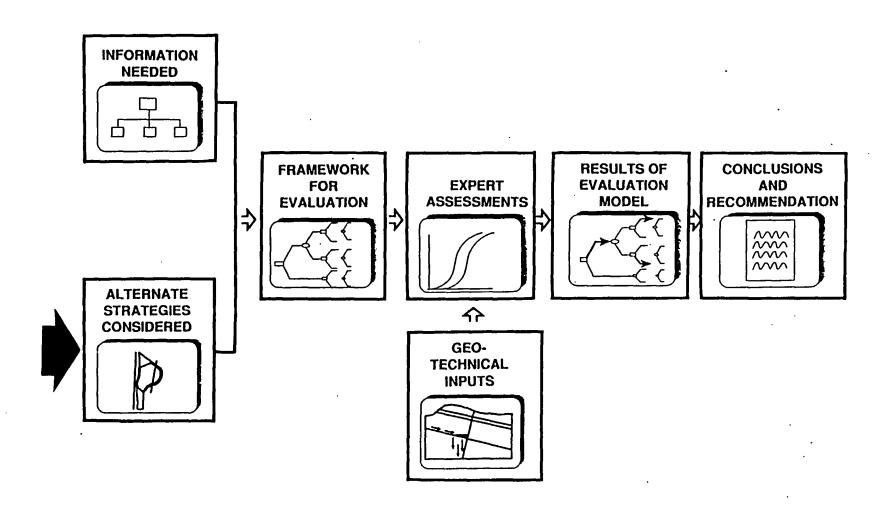
EVALUATION OF TESTING TECHNIQUES

- THE FULL CHRBA TASK GROUP THEN CONSIDERED HOW WELL VARIOUS TESTING TECHNIQUES COULD PROVIDE THE NEEDED INFORMATION
 - TECHNIQUES WERE QUALITATIVELY RANKED AS A BASIS FOR COMPOSING STRATEGIES

TECHNIQUE EVALUATION EXAMPLE WORKSHEET

	TECHNIQUES CONSIDERED									
	GEOPHYSICS		SE	BOREHO	LES	_	EXCAVATION			
ROCK INFORMATION: MATRIX PROPERTIES/ CONDITIONS	CROSSHOLE; HOLE-TO- SURFACE; SURFACE W/ BOREHOLES	W/OUT SIGNIFI- CANT SUB-	VERTICAL HOLES (ISOLATED)	ANGLE HOLES	MULTI- WELL CLUSTERS (≥2 HOLES)		SHAFT	DRIFT	RAMP	SURFACE STUDIES
PARAMETER VALUES: MEAN, STANDARD DEVIATION FOR INDIVIDUAL UNITS	L	L	М	Н	М	M	М	Н	Н	L
HORIZONTAL SPATIAL PARAMETER DISTRIBUTION VERTICAL	L	L.	М	M	М	M	М	н	н	М
	L	L	М	Н	М	М	М	M	M	L
DIRECTIONAL PARAMETER VARIABILITY	L	L	М	M	М	Н	М	н	Н	L
REPRESENTATIVENESS OF INFORMATION	L	L	M	М	М	М	M	H	н	M
CORRELATIONS BETWEEN/ AMONG PARAMETERS	L	L	М	Н	М	Н	н	Н	н	М

STRUCTURE OF THE CALICO HILLS RISK/BENEFIT PRESENTATION



- GIVEN THE DEFINITION OF INFORMATION NEEDS, THE GROUP DEVELOPED A SET OF VARIABLES OR OPTIONS THAT COULD BE USED TO COMPOSE DIFFERENT TESTING STRATEGIES
- THE VARIOUS OPTIONS HAD DIFFERENT CHARACTERISTICS WITH RESPECT TO:
 - THEIR ABILITY TO PROVIDE DIFFERENT TYPES AND AMOUNTS OF TESTING INFORMATION
 - THEIR POTENTIAL IMPACT ON THE PERFORMANCE OF THE SITE

- STRATEGIES DIFFER IN THE TYPE AND AMOUNT OF SURFACE-BASED TESTING
 - THE SURFACE PROGRAM IN THE SCP WAS INCLUDED IN ALL STRATEGIES
 - SOME STRATEGIES INCLUDED EXPANDED VERTICAL AND ANGLE BOREHOLE DRILLING FROM BOTH THE SURFACE AND THE MAIN TEST LEVEL
 - SOME STRATEGIES INCLUDED THE ADDITION OF A SMALL UNDERGROUND FACILITY IN ZEOLITIC CHR AT A LOCATION NORTH OF YUCCA MOUNTAIN AT PROW PASS

(CONTINUED)

- FOR STRATEGIES WITH UNDERGROUND EXCAVATION IN OR NEAR THE PROPOSED REPOSITORY BLOCK, THE PRINCIPAL VARIABLES WERE:
 - AMOUNT OF EXCAVATION (LIMITED vs EXTENSIVE FACILITY)
 - CONNECTION WITH THE MAIN TEST LEVEL ESF
 - LOCATION OF INITIAL PENETRATION INTO THE CHn (INCLUDING LOCATIONS OUTSIDE OF THE EXPLORATION BLOCK)
- CONTRAINTS ON POSSIBLE LOCATIONS OF UNDERGROUND FACILITIES WERE IDENTIFIED
 - MINIMUM 100 METER THICKNESS FROM BASE OF TOPOPAH SPRING TO WATER TABLE
 - FOR "OUTSIDE" STRATEGIES, A MINIMUM OF 2,000 FT FROM EXPLORATION BLOCK

(CONTINUED)

- GIVEN OPTIONS AND CONSTRAINTS, SIX GENERAL AREAS WERE TENTATIVELY IDENTIFIED AS POSSIBLE SITES FOR CHN TEST FACILITY ACCESS
- THESE LOCATIONS WERE COMBINED WITH OTHER VARIABLES TO PRODUCE AN INITIAL SET OF 24 UNDERGROUND OPTIONS

MAP SHOWING AREAS TENTATIVELY IDENTIFIED FOR INITIAL ACCESS TO CALICO HILLS AND THE BOUNDARY FOR "OUTSIDE" CONFIGURATIONS

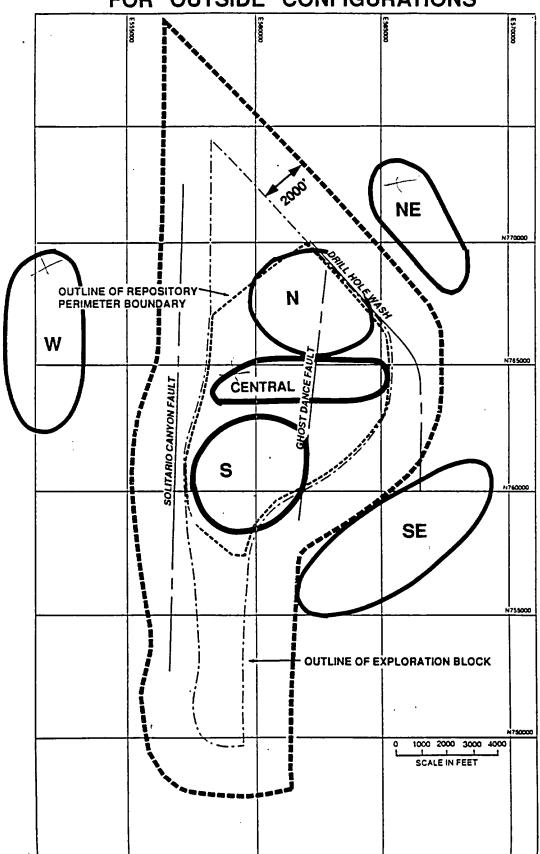


TABLE OF POSSIBLE COMBINATIONS

Location of Initial CH penetration		Extensive.	Integrate Facility w/	
General	Inside/	Operational	ESF U/G	
Area	Outside	Facility	Openings	10 #
NE	Inside	Yes	Yes	1
			No	2
		No	Yes	3
			No	4
·	Outside	Yes	Yes	5
			No	6
		No	Yes	7
			No	8
South	South Inside		Yes	9
			No	10
		No	Yes	11
			No	1 2
}	Outside		Yes	13
			No	14
		No	Yes	15
			No	1 6
Central	Inside	Yes	Yes	17
[No	18
		No	Yes	19
			No	2 0
West	Outside	Yes	Yes	2 1
			No	2,2
		No	Yes	2 3
			No	2 4

- THE FULL TASK GROUP THEN SCREENED AND AGGREGATED OPTIONS
 - OPTIONS WERE QUALITATIVELY RANKED IN TERMS OF THEIR POTENTIAL IMPACT ON PERFORMANCE AND POTENTIAL TO PROVIDE TEST INFORMATION

SCREENED CONFIGURATIONS

LOCATION OF CH PENETRATION		EXTENSIVE,	INTEGRATE w/	POTENTIAL	TEST	
GENERAL AREA	INSIDE/ OUTSIDE	FACILITY	ESF OPENINGS	IMPACT	UTILITY	
INSIDE NE		YES NO	YES		·	
INC.	OUTSIDE	YES NO	NO NO			
SOUTH _	INSIDE	YES NO	YES YES			
	OUTSIDE	YES NO	NO NO	·		
CENTRAL	INSIDE	YES NO	YES YES		·	
WEST	OUTSIDE	YES NO	NO NO			

SEVERAL POSSIBLE OPTIONS WERE SCREENED OUT

- ALL "OUTSIDE" OPTIONS CONNECTED WITH ESF WERE ELIMINATED
 - EXTENDS BOUNDARY OF FACILITY
- ALL "INSIDE" OPTIONS <u>NOT</u> CONNECTED WITH ESF WERE ELIMINATED
 - REDUCE USABLE AREA
 - EXTRA PENETRATION FROM SURFACE THROUGH REPOSITORY HORIZON

(CONTINUED)

- NE "OUTSIDE" OPTION WAS ELIMINATED BECAUSE THE AVAILABLE THICKNESS OF CHn LIMITED TEST UTILITY
- WEST "OUTSIDE" OPTION WAS ELIMINATED DUE TO UNCERTAINTY REGARDING REPRESENTATIVENESS
- CENTRAL INSIDE OPTION WAS ELIMINATED BECAUSE OF POTENTIAL REDUCTION TO USABLE REPOSITORY AREA

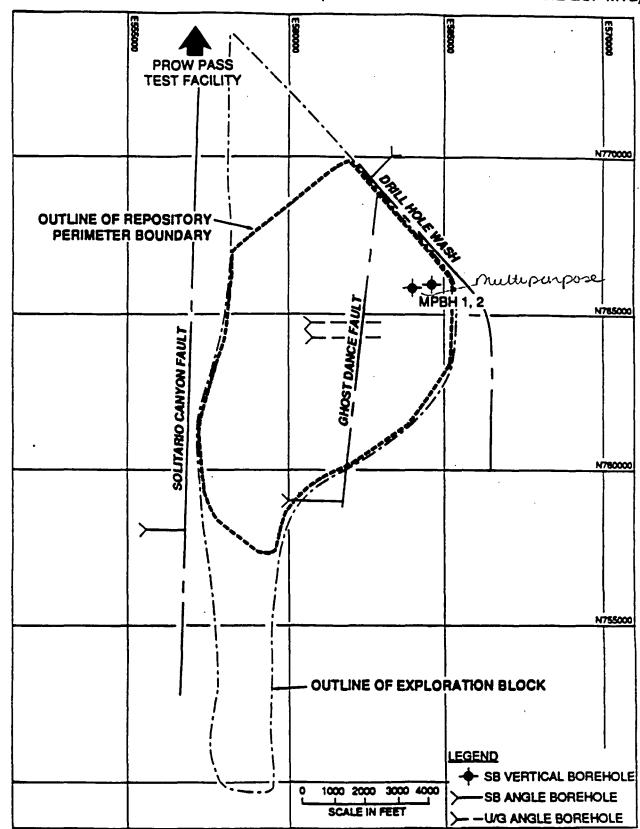
(CONTINUED)

- REMAINING OPTIONS WERE COMBINED WITH VARIOUS SURFACE-BASED TESTING OPTIONS TO CREATE EIGHT STRATEGIES FOR EVALUATION
- THE EIGHT STRATEGIES REPRESENT AN APPROPRIATE RANGE OF POSSIBILITIES IN TERMS OF THE VARIABLES DEFINED

TESTING PROGRAM PLANNED FOR STRATEGIES WITH UNDERGOUND EXCAVATION IN THE CHN

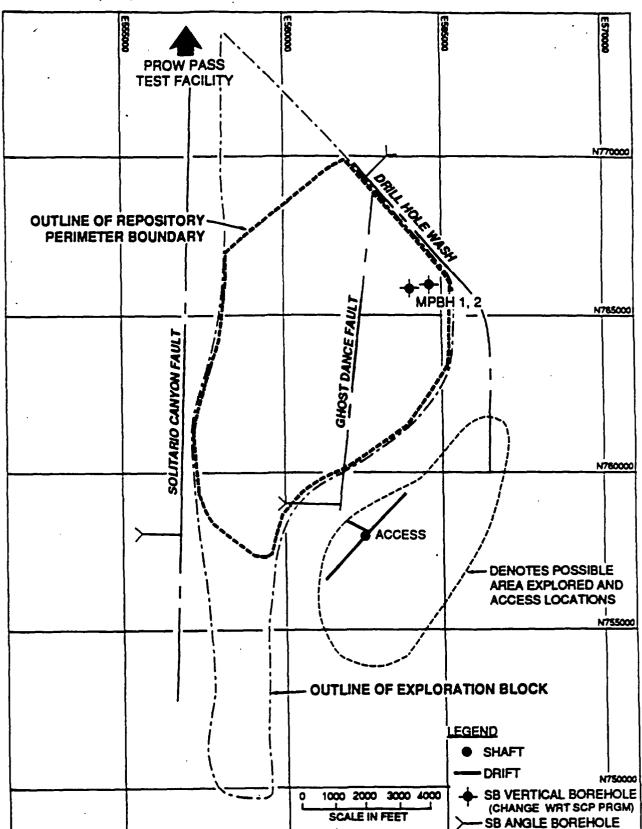
- PROGRAM BASED ON THE ORIGINAL CONSULTATION DRAFT SCP:
 - PHOTOGRAMMETRIC MAPPING
 - SAMPLING OF WALL ROCK (HYDROLOGY, GEOCHEMISTRY, GEOLOGY, ENGINEERING PROPERTIES)
 - PILOT BOREHOLE (ACCESS SHAFT)
 - HYDROLOGIC TESTING IN ACCESS SHAFT/RAMP (e.g., RADIAL BOREHOLE TEST)
 - EXPLORATORY DRILLING FROM UNDERGROUND OPENINGS
 - HYDROLOGIC TESTS OF MAJOR FEATURES INTERSECTED BY DRIFTS
- ADDITIONAL STUDIES ASSUMED FOR EXTENSIVE FACILITIES:
 - BULK PROPERTIES EXPERIMENTS (e.g., BULK PERMEABILITY TEST)
 - PERCOLATION/TRANSPORT EXPERIMENT (e.g., INFILTRATION TEST)

STRATEGY NO. 6
ADDITIONAL SURFACE-BASED TESTING (WITH U/G DRILLING FROM THE ESF MTL)



- ACTIVITIES LIMITED TO DRILLING FROM THE SURFACE AND FROM THE ESF MAIN TEST LEVEL
- ANGLED DRILLHOLES (UP TO 35 DEGREES FROM VERTICAL) FOR FAULT EXPLORATION
- PROW PASS TEST FACILITY ADDED TO PERMIT DIRECT INVESTIGATION OF FAULTING IN ZEOLITIC FACIES AND TRANSPORT TESTING
- GEOPHYSICS TO BE INCLUDED, AS APPROPRIATE

STRATEGY NO. 8
OUTSIDE; SE; LIMITED FACILITY; NO ESF CONNECTION - ADDITIONAL SBT

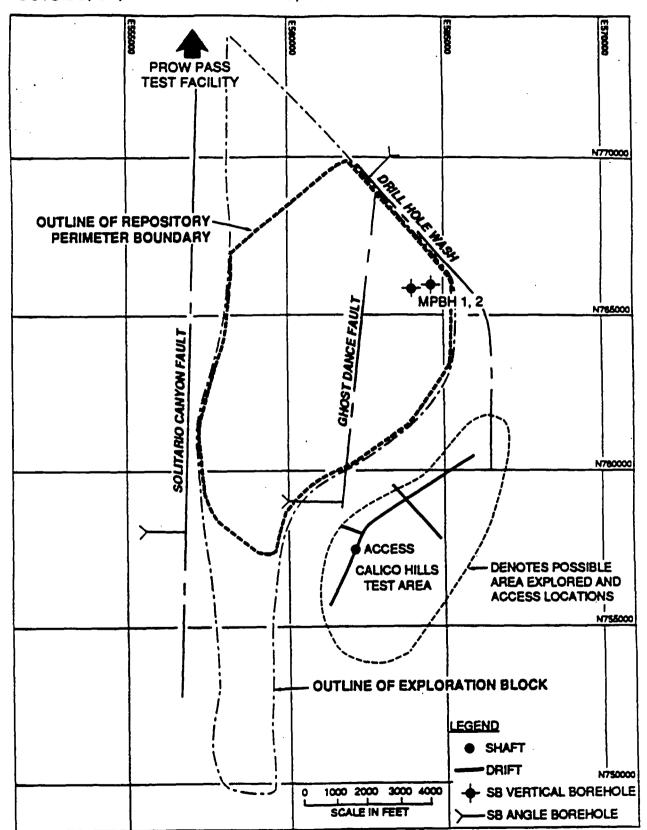


(CONTINUED)

- ATTEMPT TO USE EXCAVATION TO COLLECT DATA WHILE MINIMIZING POSSIBLE IMPACTS TO WASTE ISOLATION
- DRIFTS WOULD EXPLORE THE SOUTHERN EXTENSION OF THE GHOST DANCE FAULT (OR RELATED FAULTS)
- INCLUDE ADDITIONAL SBT (IN ADDITION TO SCP) TO MAXIMIZE INFORMATION WITHOUT EXCAVATION INSIDE THE BLOCK

24

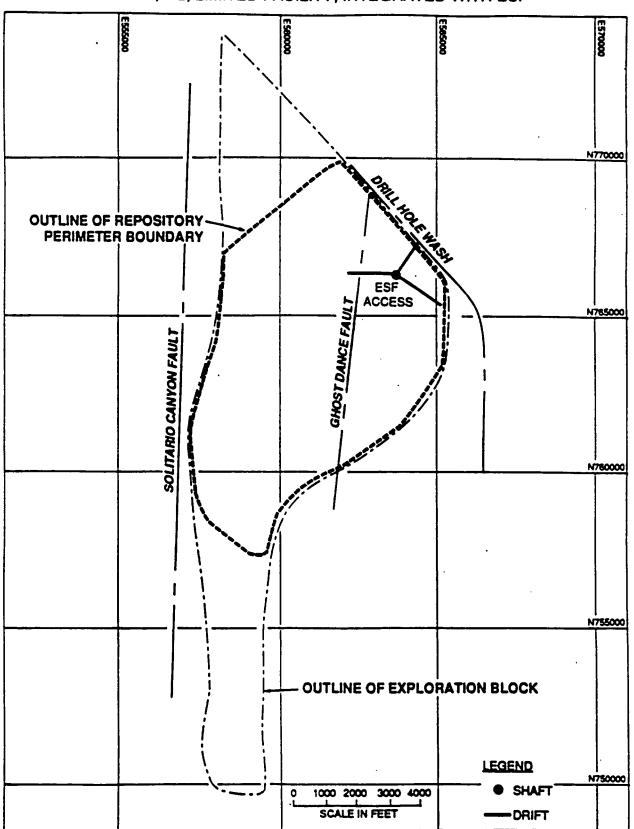
STRATEGY NO. 7 OUTSIDE; SE; EXTENDED DRIFTING; NO ESF CONNECTION - ADDITIONAL SBT



(CONTINUED)

- ATTEMPT TO MAXIMIZE TEST ACCURACY WITHOUT EXCAVATION INSIDE THE REPOSITORY BLOCK
- SIMILAR TO #8, BUT WITH EXPANDED EXCAVATION OUTSIDE THE BLOCK TO THE SOUTHEAST
- EXTENSIVE EXCAVATION OUTSIDE THE BLOCK EXPLORES FACIES TRANSITION AND THE SOUTHERN EXTENSION OF THE GHOST DANCE FAULT OR RELATED FAULTS)
- INCLUDE ADDITIONAL SBT (IN ADDITION TO SCP)
 TO MAXIMIZE INFORMATION WITHOUT EXCAVATION
 INSIDE THE BLOCK

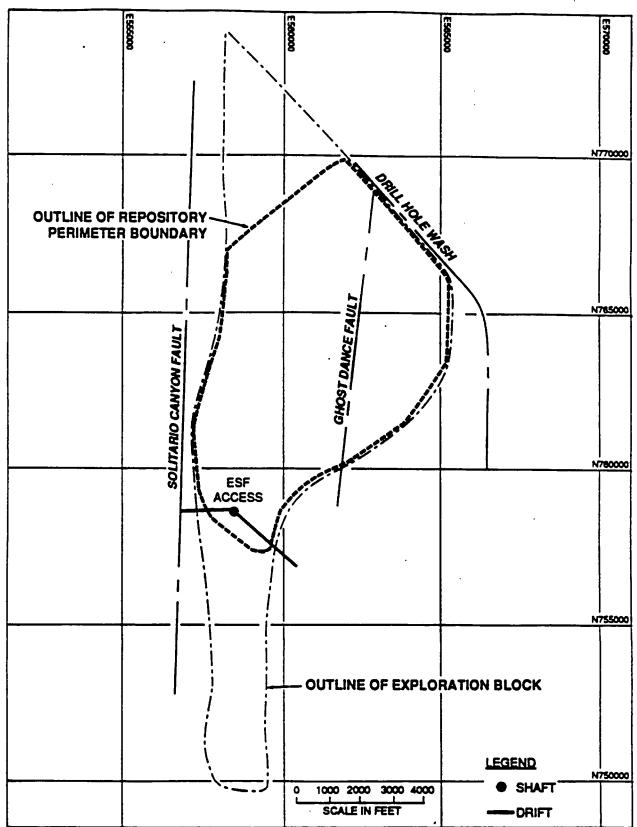
STRATEGY NO. 3
INSIDE; NE; LIMITED FACILITY; INTEGRATED WITH ESF



(CONTINUED)

- BASELINE STRATEGY, SIMILAR TO THE ORIGINAL CALICO HILLS ACTIVITY IN THE CONSULTATION DRAFT SCP
- LOCATION PERMITS ACCESS TO GHOST DANCE FAULT, DRILLHOLE WASH, AND FAULTING TO THE EAST, WITH LIMITED DRIFTING (5,000 FT)

STRATEGY NO. 4
INSIDE; S; LIMITED FACILITY; INTEGRATED WITH ESF

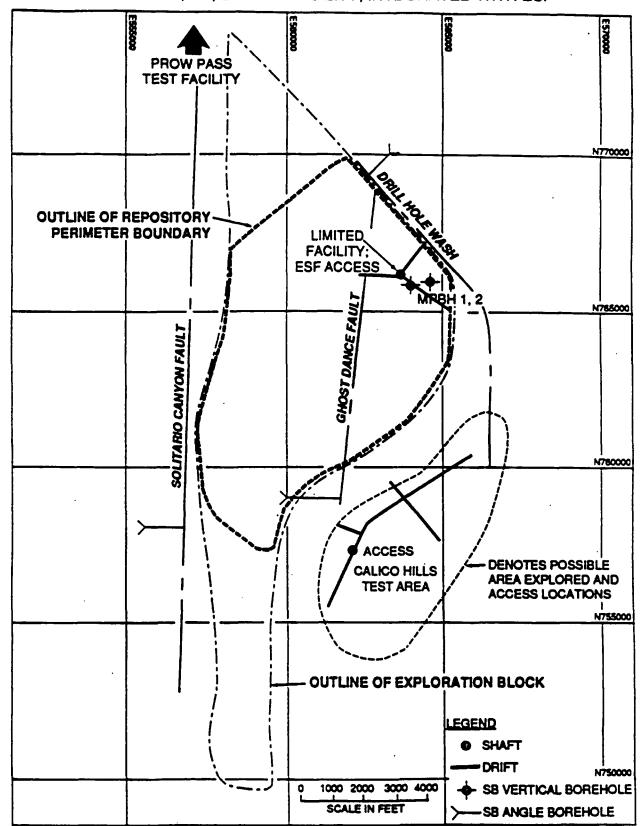


(CONTINUED)

- SIMILAR TO BASELINE STRATEGY (#3), BUT LOCATED IN THE SOUTH WHERE THE CHn IS THICKER AND VITRIC
- PERFORMANCE IMPACTS MAY BE LESS THAN FOR BASELINE
- ACCESS TO FAULTS IS REDUCED RELATIVE TO BASELINE

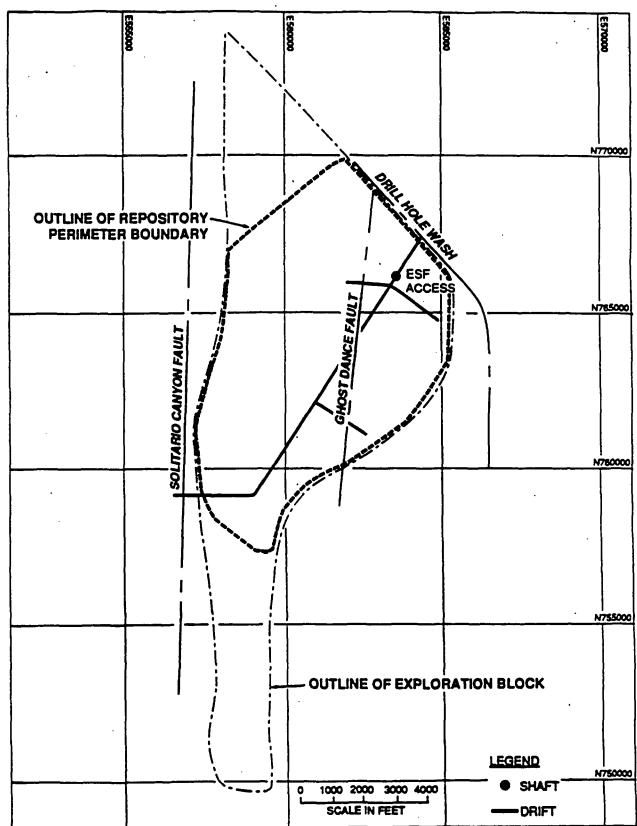
8

STRATEGY NO. 1
OUTSIDE; SE; EXTENDED DRIFTING; NO ESF CONNECTION - ADDITIONAL SBT - WITH INSIDE, NE, LIMITED FACILITY; INTEGRATED WITH ESF



- ATTEMPT TO ACHIEVE HIGH TEST ACCURACY WHILE LIMITING EXCAVATION WITHIN THE BLOCK
- SIMILAR TO #7, WITH THE ADDITION OF LIMITED EXCAVATION INSIDE THE NORTHEAST PART OF THE BLOCK
- EXTENSIVE EXCAVATION OUTSIDE THE BLOCK EXPLORES FAULTING AND FACIES TRANSITION
- LIMITED EXCAVATION INSIDE THE BLOCK EXPLORES GHOST DANCE FAULT, DRILLHOLE WASH, AND OTHER FEATURES IN THE ZEOLITIC FACIES
- INCLUDE ADDITIONAL SBT (IN ADDITION TO SCP) TO MAXIMIZE INFORMATION WHILE LIMITING EXCAVATION INSIDE THE BLOCK

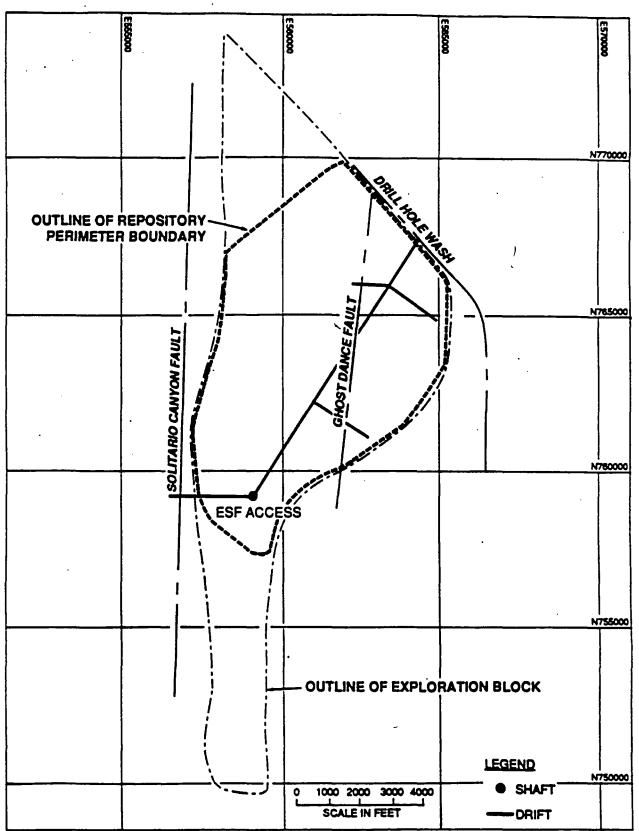
STRATEGY NO. 5
INSIDE; NE; EXTENDED DRIFTING; INTEGRATED WITH ESF



(CONTINUED)

- SIMILAR TO STRATEGY #2, EXCEPT ACCESSES WOULD BE LOCATED IN THE SOUTH, WHERE THE CHn IS THICKER AND VITRIC
- PERFORMANCE IMPACTS MAY BE LESS THAN FOR STRATEGY #2
- USE OF BOTH #2 AND #5 ASSURES THAT AT LEAST ONE STRATEGY WITH HIGH TEST ACCURACY CAN BE INTEGRATED WITH ANY OPTION CONSIDERED IN THE ESF STUDY

STRATEGY NO. 2
INSIDE; S; EXTENDED DRIFTING; INTEGRATED WITH ESF



(CONTINUED)

- ATTEMPT TO MAXIMIZE TEST ACCURACY BY PROVIDING EXTENSIVE, REPRESENTATIVE DATA
- LARGEST EXTENT OF EXCAVATION CONSIDERED INSIDE THE BLOCK
- AS MUCH AS 19,000 FT OF DRIFTING EXPLORES:
 - GHOST DANCE FAULT
 - SOLITARIO CANYON FAULT
 - DRILLHOLE WASH
 - FAULTING TO THE EAST
 - FACIES TRANSITION