Underground Exploration and Testing at Yucca Mountain

A Report to Congress and the Secretary of Energy

Nuclear Waste Technical Review Board October 1993

Nuclear Waste Technical Review Board

Dr. John E. Cantlon, Chairman *Michigan State University, Emeritus*

Dr. Clarence R. Allen *California Institute of Technology, Emeritus*

Dr. Garry D. Brewer University of Michigan

Dr. Edward J. Cording University of Illinois at Urbana-Champaign

Dr. Patrick A. Domenico *Texas A&M University*

Dr. Donald Langmuir *Colorado School of Mines*

Dr. John J. McKetta, Jr. *University of Texas at Austin, Emeritus*

Dr. D. Warner North Decision Focus, Inc., Mountain View, California

Dr. Dennis L. Price *Virginia Polytechnic Institute and State University*

Dr. Ellis D. Verink, Jr. *University of Florida, Emeritus*

Table of Contents

Executive Summary	v
Introduction	1
Background	2
Exploration and Testing — Designing and Excavating the ExploratoryFacilityFacilityStrategies for Exploration and Testing	4 4
Explore across the geologic block	4 9 12
Conclusions	12 13 14
Use rail to support tunnel boring machine operation	14 15 17 17
Develop possible repository designs in conjunction with the evolving exploratory facility design	19 19 20 20 21
Management at the Project Level	22 22 24 26
Recommendations	26 26 27

List of Figures

Figure 1 — Schematic rendering of major geologic units and vertical fault zones at the Yucca Mountain site	5
Figure 2 — Cutaway schematic rendering of Yucca Mountain geologic block showing currently proposed exploratory tunneling and possible location of repository	7
Figure 3 — Currently proposed core test area	18

This report is the 12th in a series of reports by the Nuclear Waste Technical Review Board. Reports are available from the Government Printing Office, Washington, D.C., or from the Board's office in Arlington, Virginia.

Executive Summary

Underground exploration and testing are major components of the DOE's sitecharacterization efforts at Yucca Mountain, Nevada. During the past four years, the DOE's plans for exploration and testing in an underground facility have evolved substantially, and many improvements have been made. The DOE's current program involves extensive tunneling throughout the geologic block at Yucca Mountain with the goal of gaining visual access to the complex geology at the site. It is especially important to thoroughly understand the character and extent of the faults that cross the site, as well as the site's hydrogeology and geochemistry. Once tunnels have been excavated, scientists also will be able to initiate important tests, which are necessary to assess how the natural and engineered barriers will perform under conditions similar to those in a potential repository for hot spent fuel and high-level waste. Data gathered during these tests will be used to evaluate site suitability, to predict long-term performance of the entire repository system, and to support a license application — should the site prove suitable.

In this report, the Board reviews the status of the underground exploration and testing program. In addition to a number of detailed recommendations, the Board makes three general recommendations, which are reviewed below. The Board would like to emphasize that all recommendations can and should be implemented without slowing the momentum of important site-characterization activities now under way at Yucca Mountain.

The Board concurs with the overall objectives established by the DOE for underground exploration and testing at Yucca Mountain and supports many of the changes that have been made to the design of the facility. However, the Board remains concerned that, because of past delays in initiating underground exploration and attempts to comply with overly optimistic schedules, the DOE is making important technical decisions about the design and approach to excavation of the exploratory facility without sufficient analysis. Schedules have been compressed, and until recently the DOE had planned for multiple excavation operations from a single portal and simultaneous testing activities, which the Board believes would have extended, rather than shortened, program schedules and increased costs. The Board supports the DOE's recent decision to modify this approach by eliminating competing activities during excavation of the initial underground loop. Once this portal-to-portal loop has been completed, tunneling off the loop to fault zones, in the core test area, and in the Calico Hills can begin, and important testing initiated.

The Board believes, however, that the Yucca Mountain project lacks an overall strategy for exploration and testing. To better achieve the objectives of the underground exploration and testing program, *the Board recommends that the DOE develop a comprehensive strategy that integrates exploration and testing priorities with the design and excavation approach for the exploratory facility.*

This strategy should be based on specific intermediate goals and be consistent with the scientific priorities of site characterization, realistic funding expectations, and the efficient development of the underground exploratory facility. With such a strategy, the DOE could simplify what is still an overdesigned facility, which includes excessive test support facilities and utilities.

Thermal testing should be an important component in any comprehensive strategy for exploration and testing at Yucca Mountain. *The Board recommends the resumption of underground thermal testing as soon as possible*. Since testing in the core test area is not scheduled to begin until early 1998, the DOE should consider reinitiating underground thermal testing outside the repository area. This will allow the DOE to establish a continuous testing program for the development of instrumentation and procedures and to gain as much testing experience as possible *prior* to initiating testing in the core test area.

The Board believes that the excavation of the exploratory facility could be accomplished more quickly and at less cost if the tunnels and support facilities were designed only to meet the needs of exploration and testing. For example, after the portal-to-portal loop has been completed, excavation of tunnels off the loop and in the core test area can begin using a 16- to 18-ft-diameter tunnel boring machine. The design of the core test area, where critical thermal testing will be conducted, should be simplified to allow excavation using a full-face tunnel boring machine. Although extensive tunneling is required, the DOE should continue to reduce the extent of surface and subsurface facilities and utilities to reflect the revised sequential excavation plan and the specific needs of the exploration and testing program.

If the Yucca Mountain site proves suitable and is licensed for construction, the exploratory facility is to be integrated into the repository design. Therefore, the design of the exploratory facility should remain as compatible as possible with potential repository designs. The DOE's recent proposal to reduce tunnel gradients in the exploratory facility makes it more compatible with existing repository designs.

The Board recognizes the complex regulatory and oversight constraints facing the U.S. high-level waste program and the challenges inherent in managing such a large, first-of-a-kind scientific and engineering project. However, the Board believes that a wealth of industry expertise and experience exists from which the DOE could draw more effectively. To assist program managers and to take maximum advantage of existing experience in the underground construction industry, the *Board recommends that* — as is common practice on large construction projects — the DOE establish a geoengineering board with expertise in the engineering, construction, and management of large underground projects. Members should be nationally known and their selection based on past experience serving on similar boards for projects of commensurate complexity. This geoengineering board would meet with Yucca Mountain management, staff, and contractors on a regular basis to review detailed decisions *early on* — when they are first being made — and to provide guidance on improving the management of the design and excavation of the exploratory facility.

As it stated in its March 1993 *Special Report*, the overall civilian waste management program is large and diffuse, and specific responsibilities are unclear. The Board finds this to be true as well at the Yucca Mountain project level. Even though site characterization at Yucca Mountain is not a routine construction project, the DOE should place greater emphasis on developing a more efficient system for managing the exploratory facility design and construction. In general, decisions do not reflect typical industry practice: its contracts do not include incentives for minimizing costs and meeting schedules; and the DOE has contracted for its own tunnel boring machine, rather than holding the contractor responsible for selecting and purchasing its own equipment.

Finally, many institutions, including Congress, have expressed the concern that a disproportionate share of the funding available for the nation's nuclear waste management program is being directed to overhead and infrastructure. The Board is concerned that this is leaving limited funds for important scientific work, including underground exploration and testing. For example, recently the DOE cited funding, rather than technical grounds, as a possible reason to forgo excavation of the Calico Hills unit. And funding choices may affect when important underground thermal testing will be reinitiated, or when the contractor will begin acquisition of another tunnel boring machine. The Board strongly supports the Secretary of Energy's decision to review the financial aspects of the civilian radioactive waste management program and hopes that this review will lead to a more efficient and cost-effective exploration and testing program.

Introduction

The Nuclear Waste Technical Review Board (the Board) was created in the Nuclear Waste Policy Amendments Act of 1987. As an independent agency within the executive branch, the Board is charged with evaluating the scientific and technical aspects of the Department of Energy's (DOE) program to manage the disposal of the nation's spent nuclear fuel and high-level defense waste. The Board reports its findings and recommendations to Congress and the Secretary of Energy at least twice each year.

Since its inception in 1989, the Board has followed closely the efforts of the DOE Office of Civilian Radioactive Waste Management (OCRWM) to design and implement this program. Characterization and assessment of the site at Yucca Mountain, Nevada, for its suitability for developing a permanent repository for this waste is a major component of the DOE's program. If the site at Yucca Mountain is found suitable and is licensed by the Nuclear Regulatory Commission for repository development, a complex of tunnels would be excavated in the mountain.

To determine the suitability of the site and gather the data necessary to design the proposed repository, the DOE must undertake an extensive program of surface-based and underground exploration and testing. Surface-based activities have been under way at the site for some time. Preparations for underground exploration and testing have just begun. These underground activities are the main focus of this report.

Background

In March 1993, the Board published a *Special Report* (NWTRB, March 1993) to the Congress and the Secretary of Energy. That report outlined three critical concerns that have affected the technical components of the DOE's civilian radioactive waste management program: (1) the program's overly optimistic schedules; (2) the need for a well-integrated overall waste management plan that includes transportation, storage, and disposal of radioactive wastes; and (3) the effectiveness of program management. These issues have affected the program *overall*; but the schedule and management issues raised in that report also have affected site-characterization efforts — especially the DOE's approach to underground exploration and testing at Yucca Mountain.

Underground exploration and testing will require extensive tunneling¹ through the mountain at various levels and across all geologic units to allow scientists to visually examine the complex geology at the site. It is especially important to determine the character and extent of the faults that cross the site² and to gain an understanding of the site's complex hydrogeology and geochemistry. Once the tunnels have been excavated, they will host an underground exploratory facility from which further testing will take place.

Excavating the underground exploratory facility, designated the exploratory studies facility, is an important milestone in the DOE's waste management program because it is key to achieving a number of other intermediate program goals. For example, if there are any "fatal flaws," or major disqualifying features that might lead to abandoning the site, they will most likely be revealed through the excavation of exploratory tunnels. In addition, once the exploratory facility has been excavated, scientists will be able to initiate important in-situ tests, such as thermal tests, which are necessary to evaluate how the natural geologic and engineered barriers actually will perform under conditions similar to those in a potential repository once waste has been emplaced. Data gathered during these tests will be used to determine site suitability, to predict long-term performance of the entire repository system, and to support application for the construction license — should the site prove suitable.

The exploratory facility also has the potential to become more than just a location for underground testing. If the site is judged suitable and is licensed for repository construction, major parts of the exploratory facility could be integrated into the repository. Therefore, the design of the exploratory facility should be compatible with any potential repository designs.³

¹ *Tunneling* is referred to as an underground construction activity that results in a permanent facility. This contrasts with mining, which is the process of extracting mineral deposits from the earth.

² The faults and fracture zones in the prospective repository horizon at Yucca Mountain tend to be near vertical, making their detection and characterization more feasible by tunneling.

The design and approach to excavating the exploratory facility have evolved substantially during the past four years, and much progress has been made. During the last several months, the DOE and its contractors have proposed a number of additional changes for further improvements. However, the Board is concerned that, because of past delays in initiating underground exploration and the overly optimistic schedules, important technical decisions about the design and excavation of the exploratory facility are being made without sufficient technical and scientific analysis of site-characterization issues.

This report reviews the status of the DOE's underground exploration and testing project at Yucca Mountain, Nevada; it suggests strategies to improve both the exploration and testing program and the approach to designing and excavating the exploratory facility. The Board makes several recommendations it believes will speed progress and improve cost-effectiveness. The Board believes the changes it is recommending can and should be made without slowing the momentum of important site-characterization activities currently under way at Yucca Mountain.

³ According to 10 CFR 60.15, "the number of exploratory boreholes and shafts shall be limited to the extent practical consistent with obtaining the information needed for site characterization" and "... exploratory boreholes and shafts in the [potential] geologic repository operations area shall be located where shafts are planned for underground facility construction and operation."

Exploration and Testing — Designing and Excavating the Exploratory Facility

According to a DOE presentation to the Board on April 22, 1993, the underground exploration and testing program has a number of key objectives including gathering otherwise unobtainable data on the major geologic features (units, faults, and contacts) throughout the mountain; gaining access to the underground so that various in-situ large-scale thermal, hydrologic, and mechanical tests can be initiated; and allowing a continuous, early look at the natural system to assess site suitability and provide critical data for repository design.

The Board concurs with these general objectives. And, in the following discussion offers suggestions for developing an improved strategy for underground *exploration* and *testing* at the Yucca Mountain site⁴ that is carefully linked to the design and approach to excavating the underground exploratory facility.

Strategies for Exploration and Testing

The DOE's plans for exploration and testing have changed during the past four years, and much progress has been made. Recently, several changes have been proposed to further improve the program. Because the DOE's current plans and sequence for exploration and testing are still evolving, the Board would like to use this report to outline what it believes would be key elements in a comprehensive strategy for exploration and testing.

Explore across the geologic block

Since its first meetings in 1989, the Board has emphasized the importance of gaining early access to the underground at Yucca Mountain by excavating tunnels across major geologic features at the site. The geology of the site should be explored and tests conducted not only in the welded tuff ⁵ at the repository level but also in the nonwelded tuff above and below the repository level.

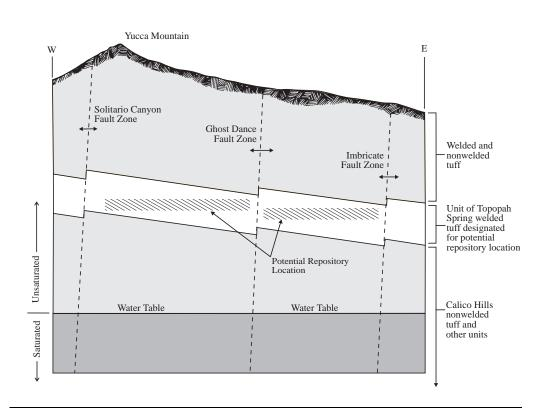
⁴ As used here, *exploration* of a site means excavating tunnels to allow human access for relatively short-term observations of geologic conditions. *Testing* means conducting longer-term scientific experiments in the excavated tunnels.

⁵ *Tuff* is a rock composed of compacted volcanic ash. It is either welded — consolidated by heat, pressure, and possibly the introduction of cementing minerals — or nonwelded. *Welded* tuff tends to be hard and highly fractured. Nonwelded tuff is usually porous and often relatively soft.

Many of the geologic features in the block, such as faults and fractures, are near vertical (see Figure 1). As a result, surface-based drilling and mapping will provide only limited information on these structures. Excavating access ramps (inclined tunnels) and horizontal tunnels (drifts) across these features is the only way to gain an accurate picture of their character and extent.

The exploratory facility design that resulted from the Exploratory Studies Facility Alternatives Study (SNL 1991) reflects this approach to exploration and testing. Tunneling *at* and *above* the repository level and *in the Calico Hills* unit below the repository will allow program personnel to visually examine and map fault zones, fractures, and joint sets in the mountain. Accordingly, any strategy for exploring and testing should include the following goals.

Figure 1 — Schematic rendering of major geologic units and vertical fault zones at the Yucca Mountain site (*not to scale*)



Note: Configuration of fault zones at depth is inferred.

Source: DOE. *Site Characterization Plan.* Vol. III, Part A, pp. 6–42. December 1988. (Modified from SNL 1987); Presentation to the NWTRB, July 13–14, 1993. SECTA-AD.CDR.124/7-2-93 (OCRWM 1993).

1. The DOE should first explore the major geologic features (above and at the repository level) by excavating the portal-to-portal loop (see Figure 2). Plans for the first phase of underground exploration call for excavating a ramp from the north portal down through the nonwelded tuff above the repository, and through the Imbricate Fault zone before reaching the repository level in the Topopah Spring welded tuff. The tunnel will then proceed across the Topopah Spring unit, crossing the Ghost Dance Fault at two places, in the central portion of the geologic block and again at the south end of the block, where the fault has a greater vertical offset. From there, excavation proceeds up the south ramp to the south portal. This first excavation sequence, which does not include excavation of any other tunnels, is referred to in this report as the *portal-to-portal loop*.

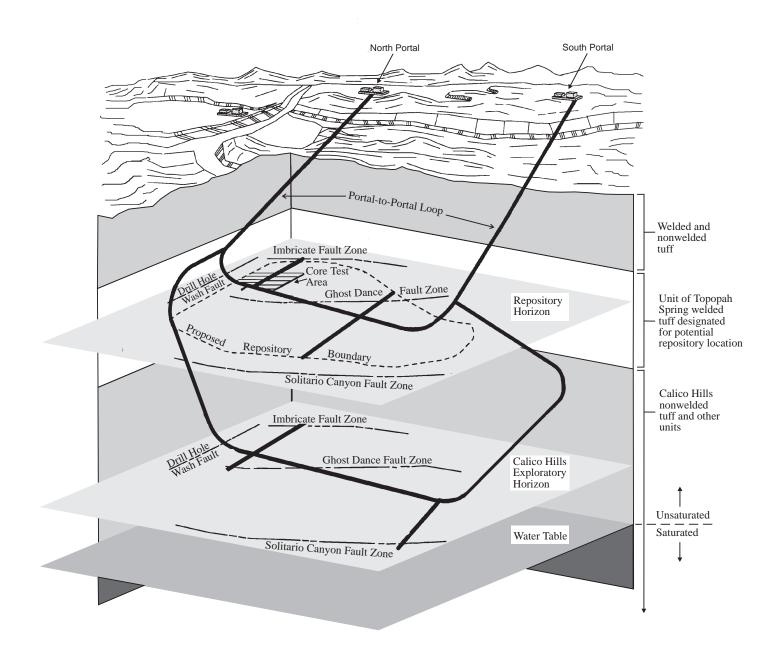
During excavation of the portal-to-portal loop, perched water and seepage may be observed and sampled. However, the only tests that should be undertaken during the excavation of the portal-to-portal loop would be to gather initial data on hydrologic properties across fault zones. To do this, near-horizontal boreholes will be drilled. They should be planned so that drilling can be conducted without interrupting the advance of the tunnel boring machine.⁶ No other delays to machine operation should be allowed unless they are to gather critical, repositoryrelevant scientific data that would later be unrecoverable. After the portal-to-portal loop has been excavated, tunnels can be excavated east and west to penetrate the Imbricate Fault and Solitario Canyon Fault zones.

According to the DOE, limited core will be taken from the underground borings. Core will be drilled as soon as possible after the fault zone is excavated. The intent is to gain access to the borehole as soon as possible to reduce the effect of air exchange with the surrounding air mass. Sensitive temperature measurements made in the boreholes will be used to indicate water movement in the fault zone.

The ESF Alternatives Study (SNL 1991) calls for the tunnel boring machine to cross the Ghost Dance Fault zone at an oblique angle. Often, faults are not present as single surfaces but occur in zones comprising a series of individual fault planes as well as regions of fractured, crushed, and altered rock. Recent surface mapping has indicated, for example, that the Ghost Dance Fault zone at Yucca Mountain may be as wide as 1,000 ft. Intersecting it at a small angle during excavation of the portal-to-portal loop could mean tunneling through extensive lengths of the zone, which could cause serious support problems and slow machine advance.

⁶ One approach might be to mount the drill rig and support equipment on a platform that bridges the travel-way behind the tunnel boring machine so that supplies can continue to the machine while drilling is under way. This should be easy to do, especially if rail transport, with its smaller envelope, is used rather than rubber tired vehicles.

Figure 2 — Cutaway schematic rendering of Yucca Mountain geologic block showing currently proposed exploratory tunneling and possible location of repository (*not to scale*)



Note: Configuration of fault zones at depth is inferred. Source: Presentation to the NWTRB, September 18–19, 1991. RERGBV5 P.125. NWTRB/9–18/19–91 (RSN 1991).

At the Board's July 1993 meeting, the DOE proposed several changes to the design of the exploratory facility; one calls for realigning the main tunnel so that it parallels the Ghost Dance Fault. Short, smaller diameter tunnels would later be excavated off the main tunnel to allow penetration and exploration of the Ghost Dance Fault at several points. This realignment could provide additional flexibility to the exploration and testing program and reduce the risks normally associated with excavating large tunnels through fault zones. However, since there may be secondary faults adjacent to the primary Ghost Dance Fault zone, flexibility in locating the main drift will be necessary so that it does not run along a secondary fault (it may not be possible to avoid more closely spaced fractures that parallel the faults).

2. The DOE should continue to thoroughly analyze the advantages and disadvantages of exploring in the Calico Hills. The Calico Hills consists of nonwelded tuff located below the repository level. Because the Calico Hills unit is a potential barrier to the transport of radionuclides from the repository down to the regional ground-water table, it is necessary to understand thoroughly the nature of jointing and faulting at this level.⁷

Based on the results of the Exploratory Studies Facility Alternatives Study and the Calico Hills Risk/Benefit Analysis (YMPO 1991), the DOE concluded in 1991 that early access to the Calico Hills would provide a net benefit when considering (1) possible postclosure risks, (2) the degree of scientific confidence in testing, (3) the potential for regulatory delay, (4) variations in program cost, and (5) the potential for phasing the tests. Examining the characteristics of the same fault zones *directly below* the repository level in the Calico Hills will provide valuable information on the flow of ground water through the unsaturated zone of Yucca Mountain.⁸ As at the repository level, additional east-west drifts would be excavated off the main tunnel through the Calico Hills to allow a full east-west traverse of the major north-south trending features.

Recently, the DOE has mentioned budget constraints as a possible reason to forgo exploration across the block below the repository horizon in the Calico Hills. The Board strongly believes that any decision to forgo exploration of the Calico Hills using tunneling should be based on a thorough scientific and technical analysis of site-characterization issues.

⁷ Faulting and fracturing in the Calico Hills unit is likely to be much different from that in the welded tuffs of the Topopah Spring (i.e., the repository level) because the welded tuffs are harder and possibly highly fractured in the fault zones, whereas soft nonwelded tuffs are not as highly fractured and may offer reduced fracture permeability along faults.

⁸ To be able to evaluate the nature of faults at different levels it would be desirable to excavate portions of the tunnel in the Calico Hills unit directly below the portal-to-portal loop.

Initiate testing

The DOE's exploratory facility design currently calls for the excavation of extensive testing areas so that multiple, simultaneous testing can be conducted. Testing facilities include: 23 test alcoves in the north ramp, 21 test alcoves in the south ramp, 44 test alcoves in the Calico Hills ramps and loop, an "alternative shaft" that extends from the repository level to the surface, and a core test area consisting of 8,400 feet of tunnel containing numerous alcoves and support facilities.⁹

A recent DOE test planning package (YMPO, September 1992) defines 42 testing activities, which will be conducted within the exploratory facility. The 42 testing activities can be grouped into four categories: exploration (16 tests); thermal (5 tests); hydrogeology/geochemistry (12 tests); and, geomechanical/engineering (9 tests). Although the Board believes the plan is a good one, it feels that the facility design and test support are more complex than required for a well-prioritized and sequential testing program. Many of these testing activities could be combined or carried out sequentially. This might allow a simplification of the core test area and, perhaps, of the exploratory facility (see discussion beginning page 17). In the following discussion, some approaches are suggested that could make the testing program more efficient.

1. Exploration — test during excavation. A number of testing activities could be conducted while excavating the tunnels and drifts. These include mapping the geology; collecting samples of perched water if encountered; collecting rock samples; evaluating excavation methods; monitoring ground support systems; monitoring drift stability; and determining the hydrologic properties of major faults. As noted previously, however, testing during excavation of the portal-toportal loop should be limited to avoid interrupting the advance of the tunnel boring machine.

2. Thermal testing — reinitiate underground testing as soon as possible. A significant issue currently facing the Yucca Mountain project is determining the most appropriate thermal loading for a repository.¹⁰ Since 1991, a strong rationale has evolved for the argument that thermal effects will be the main cause of vapor and water flow in a repository, no matter what thermal loading ultimately is chosen. The rationale is based on models that are backed by limited data obtained from G-Tunnel thermal testing. The G-Tunnel thermal tests were conducted over

⁹ Based on the 1992 construction cost estimate for the exploratory facility (RSN 1992).

¹⁰ *Thermal loading* refers to the amount of high-level waste emplaced per acre of repository area. Higher loadings cause higher repository temperatures, which may help drive moisture away from waste packages but which may also make projections of long-term repository performance more difficult.

a nine-month period in welded tuff at Rainier Mesa, Nevada Test Site. Tests consisted of a single heater simulating *horizontal* borehole emplacement of a small waste package (an alternative to the vertical borehole concept then favored). Because no additional testing has been conducted since the G-Tunnel effort was terminated in 1989, these data, which are very limited in scope, provide the only underground thermal test data available to the program.

Because of this four-year hiatus in underground thermal testing, the program currently lacks sufficient field testing experience, proven instrumentation for underground testing, and a well-developed testing strategy. The present DOE plans call for thermal testing to be conducted in the core test area off the main tunnel of the portal-to-portal loop. Unfortunately, a recent DOE schedule shows the reinitiation of thermal testing in the core test area has continued to slip during the last 16 months, from November 1996 to early 1998 (DOE 1993). Underground thermal testing should be reinitiated as soon as possible. The Board believes that it is critical to develop instrumentation and procedures and gain as much testing experience as possible *prior* to initiating testing in the core test area. The Board places high priority on understanding the effects of thermal loading on a potential repository through a *continuing* program of thermal testing.¹¹

An overall testing strategy presented to the Board by the DOE in July as an "ideal" approach calls for at least three years of prototype underground thermal testing (outside of the repository block). This would be followed by testing in the core test area consisting of two or more years of test planning, ten years of testing, and one-and-a-half years of analysis and data reduction.¹² All underground test configurations would be designed to simulate the anticipated repository configuration.¹³

Several proposals for reinitiating prototype underground thermal testing have been presented to the Board. At a Board meeting on the exploratory facility in November 1992, the DOE reviewed the advantages of developing an in-situ prototype thermal test facility at Busted Butte (several miles south-east of Yucca Mountain in an outcropping of Topopah Spring welded tuff). At the July 1993 Board meeting in Denver, the DOE made a strong case for initiating a large heated-block test, which was referred to as an "off-block prototype in-situ thermal

¹¹ In-situ heater tests of sufficient size to include scaling and heterogeneity effects are needed to test fundamental hypotheses. It was proposed that in-situ testing be defined to meet two needs, short to medium duration (i.e., 1 to 7 years) to support and defend license application, and long duration (i.e., 50 to 200 years) to provide performance confirmation (Wilder 1993).

¹² Ibid.

¹³ Ibid. One configuration would make use of 21-5.5 Kw heaters in three parallel drifts, simulating repository waste emplacement drifts.

test."¹⁴ This plan involves cutting a 10-ft by 10-ft by 15-ft block out of welded tuff, installing heaters and instrumentation, and initiating testing that would continue for five to seven years. One disadvantage of this option is the data obtained would be of limited value because a large block is a poor representation of a potential repository.¹⁵

Given the potential for continuing delays in the construction of the exploratory facility — and access to the core test area — development of a prototype underground testing facility (outside the core test area) may prove to be a very timely and cost-effective investment, and could reduce the urgency of early excavation of the core test area.

3. Hydrogeologic/geochemistry testing — begin as soon as possible. Seven of the twelve planned hydrology/geochemistry tests are part of the unsaturatedzone percolation test plan. In its test prioritization studies, the DOE has referred to these tests as having high priority (YMPO, November 1992). The DOE plans to conduct these tests in alcoves throughout the exploratory facility to evaluate fluid and gas flow in geologic units, between units, and across major and minor structures (faults, joints, bedding plane partings). These tests should be started as soon as possible but should not interfere with the advance of the tunnel boring machine during the excavation of the portal-to-portal loop. Here again, perhaps tests could be carried out from drill platforms that bridge the travel-way behind the tunnel boring machine so as not to delay excavation.

4. Geomechanical/engineering testing — perform during excavation. Much of the needed data on ambient rock characteristics and geomechanical properties can be gathered through well-planned mapping and construction monitoring activities conducted *during* excavation. The movements and mechanical stability of openings can be monitored during excavation using multiposition extensometers. How thermal loadings will affect the mechanical properties of the rock can be determined as an add-on to the thermal testing needed to evaluate the hydrologic properties of the host rock.

¹⁴ Ibid.

¹⁵ The Board also is aware of a proposal to set up a testing facility at Fran Ridge. This proposal had been studied prior to the Board's inception in 1989. The Board has not been briefed on the status of this proposal.

Establish exploration and testing strategies, priorities, and goals

The DOE should develop a *comprehensive strategy* for exploration and testing. The current revised plans for conducting sequential exploration and testing, although much improved, are still evolving. The plans appear to reflect some degree of general prioritization; however, no detailed documentation has been made available to the Board that identifies either specific priorities or a basis for any prioritization. This lack of a comprehensive testing strategy is reflected in the current complex design of the underground facility, which contains excessive test support facilities and utilities. Specific milestones for excavation *and* testing should be organized around specific intermediate goals and should be consistent with scientific needs, realistic funding expectations, and the efficient management of the excavation of the underground exploratory facility.

Continuous reevaluation of the exploration and testing program as the final design of the exploratory facility progresses will provide the opportunity to fine tune the program. For example, the DOE should consider relocating some tests presently planned for the surface-based drilling program to drill sites within the exploratory facility. Tunneling provides the opportunity to locate the near-vertical faults, which have a strong and local effect on the hydrology and geochemical properties of the rock. When a fault is crossed, sampling can be undertaken across the fault and at known distances from it. The resulting data can be better related to the existing features. In some cases, this could offer an advantage over drilling long drillholes from the surface. In addition, given the slow drilling rate of the LM-300 deep dry coring drill and the long drill lengths required when drilling from the surface, shifting appropriate tests to the underground could speed program progress and reduce costs.¹⁶

Conclusions

1. Exploring across the geologic block to gather the data necessary for an early determination of the site's suitability for repository development is of highest priority. Exploration should be conducted across the site above, at, and below the repository level. Tunnels should intersect anticipated major faults and any major unknown structures passing through the repository block so that typical in-situ conditions in the key geologic units (including frequency of fractures) can be evaluated.

¹⁶ The DOE's surface-based drilling program foresees drilling approximately 40 holes to depths of 1,500 to 3,000 ft. The first hole, UZ-16, which is 1,686 ft deep, took ten months to drill.

2. Underground thermal testing should be reinitiated as soon as possible. The DOE needs to understand the effects of heat on a potential repository through the establishment of a *continuous* testing program. Because of the four-year hiatus in underground thermal testing and the possibility for continuing delays in the excavation of the exploratory facility, the development of an off-site underground test facility has merit. Such a facility also could reduce the urgency of early excavation of the core test area.

3. Some drilling and testing presently planned for the surface-based program could be accomplished better (or more economically) from drill sites within the exploratory facility.

4. The program lacks a *comprehensive strategy* for exploration and testing that is based on established intermediate goals and is consistent with the scientific needs of site characterization, realistic funding expectations, and the efficient management of the excavation of the underground facility. Although greatly improved, the current exploration and testing program should contain specific milestones and priorities for exploration and testing in the exploratory facility.

Strategies for Design and Excavation of the Exploratory Facility

The design of the underground facility and the DOE's excavation approach have evolved substantially during the past four years. At the Board's July 1993 meeting, the DOE presented the most recent proposed changes to its current exploratory facility design. The Board believes that several of the proposed design changes (e.g., reducing tunnel gradients) offer improvements over the previous design. Some of the changes being considered require further evaluation (e.g., realigning the portal-to-portal loop; for example, at what distance should the portal-to-portal loop parallel the Ghost Dance Fault?).

The Board would like to take this opportunity to briefly review strategies it believes will further improve the DOE's current exploratory facility design and speed the underground excavation and testing program. Although the following discussion addresses the original baseline plan, recently proposed changes to the current design also are addressed where appropriate. The Board suggests that the DOE consider the following options during excavation of the underground exploratory facility.

Delay competing excavation activities until completion of the portal-to-portal loop

The fastest, most economical excavation of the 26,000-ft-long portal-to-portal loop from the north portal through the main tunnel to the south portal would be to proceed without competing simultaneous excavation activities from the same portal. Multiple excavation activities from a single portal will interfere with the advance rate of the tunnel boring machine. Interruptions to machine operation should only be allowed if the need arises to gather critical, repository-relevant scientific data that would later be unrecoverable. After the machine has transited from the north to south portals (an operation that should take about 12 months), access would be available from the south portal for excavating alcoves and turnouts and to begin early testing activities. At the same time, activities supporting excavation of the exploratory facility, such as mucking,¹⁷ could be continued from the north portal. The Board strongly supports the DOE's recent proposal to drive the portal-to-portal loop without interrupting the advance of the tunnel boring machine.

After completing the portal-to-portal loop, excavation of additional east-west tunnels, as well as the core test area, can begin using a smaller tunnel boring machine. Driving a tunnel west to the Solitario Canyon Fault zone is high priority because it would complete a full east-west traverse of the major north-south trending features. Also high priority is excavation through the Calico Hills unit directly below the proposed repository horizon. To be able to evaluate the nature of faults at different levels it would be desirable to excavate portions of the tunnel in the Calico Hills unit directly below the portal-to-portal loop. Access to the Calico Hills could be obtained from the north-south ramps (see Figure 2) or from a separate surface portal. Creating a separate portal offers the advantage of reducing the number of activities taking place off the portal-to-portal loop and reducing the possibility of adversely affecting the repository operational area. A separate portal also might allow excavation of the Calico Hills unit to be carried out as early as funding will allow.

Use rail to support tunnel boring machine operation

The Board recommends the use of rail, rather than rubber tired vehicles, to support tunnel boring machine operations. The use of rail to transport people and materials in and out of the tunnel is more efficient and cost-effective. Rail will

¹⁷ The removal of all excavated rock (muck) will be undertaken using a conveyer, which will transport the excavated rock out through the north portal. Conveyer operations should be devoted entirely to the support of the tunnel boring machine until completion of the portal-to-portal loop.

greatly reduce the potential for introducing petroleum products into the underground. Rail lines can be laid quickly on excavated tunnel floors without further floor preparation, and rail will allow a wider ventilation area and make it easier to back up the tunnel boring machine during excavation of alcoves. Finally, rail transport offers the safest means of controlling the movement of people into and within an underground facility. In addition, the use of rail generally requires a smaller operational area (7-by-7-ft rather the 12-by-12-ft required by rubber tired vehicles [Sperry 1993]), which will allow a more efficient use of the tunnel space. This space could be used, for example, to install platforms that bridge the rail from which testing and drilling operations could be carried out during excavation of the portal-to-portal loop without interrupting the advance of the tunnel boring machine. This could allow early initiation of important hydrogeologic testing activities while reducing the number of alcoves that will be needed.

The use of conventional rail support for tunnel boring machine operation requires relatively flat gradients along the lengths of the tunnel.¹⁸ During the July 1993 Board meeting, the DOE presented proposals to reduce the relatively steep gradients in the baseline plan. The Board supports the DOE's decision to lower the gradients along the ramps and main tunnel to 2.6 percent or less, which allows the use of conventional rail transport during exploratory facility construction.

Keeping the gradients along the tunnels relatively flat offers an additional advantage. During recent months, interest has increased in emplacing large, self-shielding waste packages in repository tunnels (in-drift emplacement). An exploratory facility with steep gradients could *foreclose* the use of conventional rail in a repository. If in-drift emplacement proves to be the preferred strategy, repository gradients should be flat, and the option of rail transport to haul the large waste packages should be maintained.

Excavate smaller diameter tunnels outside the portal-to-portal loop

The portal-to-portal loop, which will be advanced without competing excavation activities, will be excavated with a 25-ft-diameter tunnel boring machine. The DOE plans to excavate *all other tunnels* (including those excavated off the portal-to-portal loop) using smaller tunnel boring machines.¹⁹ There are sound

¹⁸ The baseline plan (DOE 1988), as revised in 1991 as a result of the ESF Alternatives Study (SNL 1991), shows steep gradients for the main north-to-south loop: a slope of 6.9 percent from the north ramp to the Topopah Spring level, then a slope of 4.7 percent across the block, and a 1.6 percent climb to the south portal. These gradients are too steep for the use of conventional rail.

¹⁹ This includes the tunnels in the underlying Calico Hills formation, in the east-west exploratory tunnels, in the core test area, and in any prototype testing facility.

technical, cost, and schedule reasons why excavating smaller tunnels outside the portal-to-portal loop is preferable. Smaller diameter tunnels are more stable structurally, particularly when excavating in fault zones. Using a smaller machine outside the portal-to-portal loop will be more efficient and more cost-effective because smaller diameter tunnel boring machines advance faster through rock,²⁰ can be moved more rapidly from point to point, and can be used more efficiently to excavate intersections. Finally, the smaller the tunnels, the easier they are to backfill if they cannot be integrated into a potential repository.

The Board supports the DOE's decision to use a smaller machine outside the portal-to-portal loop. However, the DOE must plan now for the start of additional tunnels with at least one, perhaps two, smaller tunnel boring machines. According to the DOE schedule (DOE 1993), the new 25-ft machine should begin excavation of the portal-to-portal loop in July 1994. Based on industry standards and the DOE decision to excavate portal to portal without interruption, excavation of the portal-to-portal loop should take no more than approximately 12 months. If this schedule is met, the contractor should have the smaller tunnel boring machine on site ready to begin excavation by July 1995.

The Board is concerned that possible delays in acquiring a smaller machine could further delay the site-characterization program. Because of these potential delays and because of budget constraints in the program, the Board suggests that the DOE let the contractor acquire all future machines (equipment should be owned by the contractor). A number of options are available for obtaining a machine at much lower costs in much less time than was required for the DOE to purchase the new 25-ft machine.²¹ For example, the contractor could rent, or possibly purchase, a used machine for use on the project.

²⁰ Industry experience during the last few years indicates that minimum overall advance rates during tunneling should run about 100 ft per working day for a 25-ft machine and 125 ft per working day for an 18-ft machine in the welded tuff of the Topopah Spring formation. Rates in the softer nonwelded tuff of the Calico Hills formation for a 16- to 18-ft machine should average 175 ft per day. Construction risks and delays increase with increased tunnel size and include delays to install additional rock support in fault zones or other zones of low rock quality; for increased machine maintenance due to larger, less reliable components; for more frequent cutter changes (especially in hard rock); and slower production rates. Costs also increase with increasing size. Experience shows that a 25-foot tunnel costs about 1.5 times as much as an 18-foot tunnel. (See also Gertsch and Ozdemir 1991.)

²¹ In a recent memorandum (NWTRB, August 1993), the Board recommended to DOE management that consideration be given to acquiring a government-owned tunnel boring machine currently parked in N-Tunnel at Rainier Mesa, Nevada, for use at nearby Yucca Mountain.

Use a tunnel boring machine to excavate the core test area

The core test area will be the location of critical intermediate and long-term thermal testing. To maximize the ability to extrapolate test results to repository scale, this testing should be carried out under conditions that approximate *as exactly as possible* the conditions in a potential repository, which will be excavated using a tunnel boring machine.²² Under the present design, the core test area is very complex (see Figure 3). It contains many rooms and alcoves, a number of which have been designated for use as offices, store rooms, shops, and warehouses. Its current configuration contains many right-angle intersections making excavation with a tunnel boring machine impossible. The Board recommends that the core test area be simplified to allow excavation using a full-face tunnel boring machine that is capable of a small turning radius. Alcoves planned for activities other than thermal testing should be minimized. Use of drill and blast technology or other equipment, such as a mobile miner or other high-risk technologies, should be avoided.²³

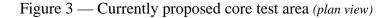
Reduce and simplify surface and subsurface facilities and utilities

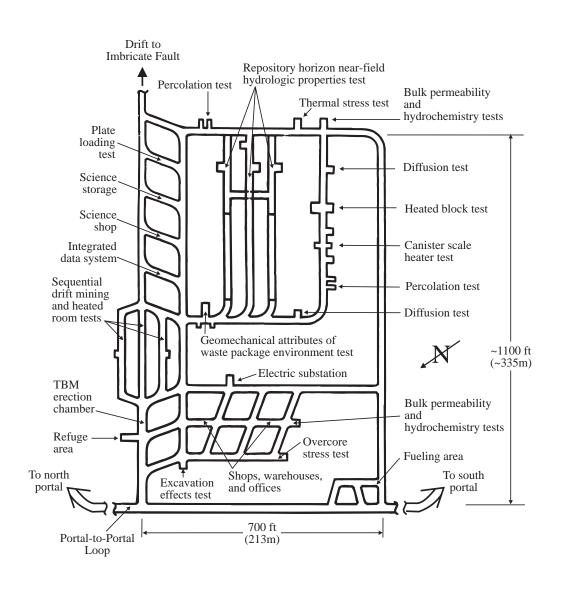
Plans for surface and subsurface facilities and utilities have not been modified sufficiently to reflect the revised excavation plan; they still reflect to a large degree the extensive support necessary for *multiple* operations from the same portal and *simultaneous* testing.²⁴ At the recent north ramp 90 percent design review, the Board learned that the muck conveyor system is still being designed to support multiple excavation operations from the same portal as well as drill and blast operations during the excavation of the portal-to-portal loop. Now that the DOE has decided to delay competing excavation activities until after completing the portal-to-portal loop and to use smaller tunnel boring machines for all other

²² A recent LLNL prepublication report (Buscheck, Wilder, Nitao, 1993) argues that heater tests are required within the proposed repository block at thermal loading conditions that are representative of proposed repository conditions.

²³ Two significant concerns are the roughness of tunnel walls and the extent of fracturing of rock surrounding the tunnels that would be created using drill and blast methods. Roughness may affect radiative heat transfer from waste packages to tunnel walls. Mechanical stability and stress conditions in the wall rock would also be significantly altered by drilling and blasting.

²⁴ For example, support facilities at the Topopah Springs level consist of a power substation, waste water facility, and 18,700 ft of utilities including dual 15kv power feeds, mechanical utilities (a 6" compressed air line, an 8" water line, and a 6" drain line), and an integrated data system (fiber optics). The core test area contains a power substation, and 10,500 feet of utilities. The Calico Hills contains a waste water facility, shop facility, two power substations, and 13,300 feet of utilities (RSN 1992).





Source: DOE, YMSCP, Title 1, *Design Summary Report*, Vol. 3, Design Drawings, September 3, 1991, Drawing No. YMP-025-2-MING-M133 (DOE 1991).

excavation, the underground utility requirements are no longer needed. They should be reduced to reflect the revised sequential exploration and testing program.

Portal development and surface facilities also should be simplified to reflect the requirements of the revised program. The Board strongly supports the DOE's recent decision to eliminate the steel arch portal extension in the north portal and suggests other simplifications, such as the use of temporary surface support facilities, to save money and speed program progress.

Develop possible repository designs in conjunction with the evolving exploratory facility design

As mentioned above, if the site at Yucca Mountain proves suitable and is licensed by the Nuclear Regulatory Commission for repository construction, the exploratory facility would probably become an integral part of the repository. Although extensive tunneling will be required, the exploratory facility should be no larger than necessary for exploration and testing. At the same time, potential repository preliminary designs must be developed *in conjunction* with the final design of the exploratory facility.

Possible options for a repository design were presented to the Board by the DOE in 1990 and again recently. One design included a multilevel repository with flat gradient (near horizontal) tunnels at each level. This design would allow the use of conventional rail during the construction of the proposed repository as well as during repository operation. As already mentioned, this option is becoming more attractive as interest grows in the use of large, self-shielding, drift-emplaced waste packages. The current change in the exploratory facility from steep to flat gradients is compatible with a multilevel repository design.

Conclusions

1. The DOE's current plan to advance the tunnel boring machine through the portal-to-portal loop at the repository level from the north to the south portal without interruption from competing excavation or testing operations is strongly supported by the Board. This is not only the most efficient and cost-effective construction approach, but it also will allow earliest access to major geologic features and provide access to the exploratory facility from both the north and south portals. Assuming only minimal delays, this transit can be accomplished in approximately 12 months.

2. The use of rail, rather than rubber tired vehicles, is the most efficient and cost-effective way to support tunnel boring machine operations. Rail will allow more efficient use of tunnel space.

3. Plans are not yet under way to acquire additional smaller diameter tunnel boring machines for excavating tunnels off the portal-to-portal loop and in the core test area. Possible delays in acquiring smaller machines could further delay the site-characterization program.

4. The surface and subsurface facilities and utilities still have not been sufficiently reduced to reflect recent project changes. Once that has been accomplished, the site-characterization program can proceed more quickly and at reduced costs.

5. Conditions in the core test area, the site of critical intermediate- and long-term thermal testing, should approximate as precisely as possible conditions that will be present in a potential repository. Excavating the core test area using a full-face tunnel boring machine, rather than using drill-and-blast techniques or other high-risk excavation technologies, will create the necessary conditions.

Recommendations

The Board makes the following recommendations.

Recommendations for exploration and testing

1. Explore across the block to access the major geologic features, many of which are near vertical and north-south trending. These features should be explored above, at, and below the repository level. Any changes to this plan should result from sound analysis of site-characterization issues.

2. The DOE should reinitiate its underground thermal testing program as soon as possible to allow the development of instrumentation and procedures and to gain as much testing experience as possible *prior* to initiating testing in the core test area. Given the potential for continuing program delays — including delays in excavating the core test area — development of an underground testing facility (outside the core test area) may prove very timely and cost-effective.

3. Existing plans should be expanded to produce a *comprehensive strategy* for exploration and testing. Priorities and goals should be based on specific intermediate goals and be consistent with the scientific needs of site characterization and with realistic funding expectations. The strategy should reflect an integration of exploration and testing priorities with efficient excavation of the underground facility based more on current practices in the underground construction industry.

Recommendations for design and excavation

1. The DOE's plan to excavate all tunnels other than the portal-to-portal loop using smaller tunnel boring machines is a good one. However, considering the schedule for the portal-to-portal loop, plans must be made *now* to acquire at least one smaller tunnel boring machine so that excavation of other tunnels can begin as soon as the portal-to-portal loop has been completed. The construction contractor, rather than the DOE, should write the specifications for and purchase its own machines based on the needs of the project.

2. Surface and subsurface facilities and utilities should continue to be simplified to reflect the new excavation sequence; as part of this effort, the core test area also should be simplified so that it can be excavated using a full-face tunnel boring machine.

Management at the Project Level

The Board recognizes the complex regulatory and oversight constraints facing the U.S. high-level waste management program in general and the challenges inherent in managing this large scientific and engineering project in particular. However, most of the construction activities required to develop the exploratory facility are well within the experience of the underground construction industry.²⁵ Tunnel support and excavation conditions are not particularly extreme as compared to other underground projects, and technology for rapid and safe excavation and tunnel support are well developed. The Board believes a wealth of expertise and experience exists from which the DOE could draw — even for this first-of-a-kind facility.

Project Decisions

The Board has found that important project decisions often do not reflect what would be considered standard practice in the underground construction industry. Three areas where improvements would make the project more efficient are discussed briefly below.

1. Contracting practices for the project are not typical of the industry and do not encourage competition or innovation. According to the DOE, a cost-plus award-fee contract was chosen for the exploratory facility because construction goals are subject to being overridden by scientific and technical needs. However, the Board remains unconvinced that a cost-plus award-fee contract is the best type of contract to be used for the design and construction of the exploratory facility.²⁶ The standard industry contract is the firm fixed-price contract, which is open to competition and awarded to the lowest bidder. It is the most common type of contract used because it provides the greatest performance incentives to the contractor.

To help control the cost and time required for exploratory facility construction, the DOE should develop cost and schedule incentives for current contracts. The Board also suggests that the DOE consider using conventional fixed-price or cost-plus incentive-fee contracts on future portions of the exploratory facility.²⁷

²⁵ *Underground construction industry* refers to those who participate in the construction of permanent underground facilities (e.g. hydroelectric, public transportation, public water systems).

²⁶ Questions also have been raised by DOE Assistant Secretary Thomas P. Grumbly about the efficiency of the DOE's award fee contracts (*Energy Daily*, Monday, July 19, 1993).

²⁷ This type of contract could be used, for example, for the excavation of accesses and the traverse of the Calico Hills, especially if exploration is conducted from a separate portal or during the construction of a prototype thermal test facility.

The Board also believes that, to avoid the potential litigation associated with contractual relationships, a disputes review board should be included in all construction contracts. These boards have been used successfully for 20 years in the construction industry to reduce the adversarial relationships between owner and contractor that often result from differing contract interpretations. Standard contract language exists for establishing a disputes review board.²⁸

2. The DOE departed from the standard practice in the underground construction industry when it developed specifications for and purchased a new 25-ft tunnel boring machine. There is little precedent in the industry for the owner of a project purchasing the tunnel boring machine that will be used by a contractor on a cost-plus basis. The typical approach is to obtain the services of a contractor who then writes the specifications for and purchases (equipment is owned by the contractor) all of the equipment necessary to do the job, including the tunnel boring machine, its trailing gear, and any other elements necessary to support excavation.²⁹ When the job is over, the contractor has the option of selling the machine and equipment or using it on another job.

3. In general, the Board believes that the excavation of the exploratory facility could be accomplished more quickly and at less cost if the tunnels and support facilities were designed only to meet the needs of exploration and testing. Instead, the DOE appears to have overdesigned the exploratory facility. For example, the number of alcoves in the facility in general and in the core test area specifically are excessive (see discussion, page 17). The portal-to-portal loop is being excavated with larger diameter tunnels than necessary for an exploratory facility,³⁰ and it appears that many special, and probably unnecessary, features are included in the DOE's specifications for the new 25-ft tunnel boring machine. Finally, utilities and support facilities are in excess of what is required for this exploration program. Reducing the complexity of the facility and of the surface and subsurface facilities and utilities will speed program progress and reduce costs.

The U.S. underground engineering and construction industry is a world leader in designing, managing, and constructing major underground projects. If the DOE were to adopt applicable technology and aspects of the design, management, and

²⁸ See National Research Council, 1974 and American Society of Civil Engineers, 1991.

²⁹ The contractor is completely accountable for the performance and daily operation of the machine. As a result, the contractor will be motivated to design, acquire, operate, and maintain all equipment (including tunnel boring machines) in a timely and cost-effective manner.

³⁰ In a March 1993 letter to the Secretary of Energy (NWTRB, March 25, 1993), the Board expressed its view that "the technical basis for the DOE's choice of larger diameter tunnels for assessing site suitability was not a compelling one."

engineering practices used in the industry, time and cost savings could be realized that could help minimize potential delays and free money for important scientific and technical activities.

To take advantage of this existing experience, the DOE should establish as soon as possible a geoengineering board, which would work with the technical and management staff and report to Yucca Mountain project management. Large underground construction projects, such as subway systems, the superconducting super collider, and hydroelectric facilities, use such geoengineering boards. These boards are typically composed of four-to-seven members with expertise in engineering, construction, and management of large underground projects. Such a geoengineering board could meet regularly with Yucca Mountain Project management, staff, and contractors to review detailed decisions early on — *when they are first being made*. Potential members should be nationally recognized and be selected based on experience serving on similar boards for projects of commensurate complexity.³¹

The DOE does at times use technical review panels. However, these technical reviewers traditionally are employed by the DOE or firms that are under contract to the DOE, and they often lack adequate experience on tunneling projects of similar complexity. For example, at the recent 90 percent design review, of 41 review team members, all were employees of the DOE or under contract to the DOE on this program,³² and few had experience on projects using tunnel boring machines. As a result, issues such as those mentioned above, which could easily have been resolved early in the design stage by a geoengineering board, were still being evaluated during the 90 percent design review.

Organizational Structure and Management at the Project Level

As the Board stated in its *Special Report*, the overall civilian radioactive waste management program (OCRWM) is large and diffuse, and specific responsibilities are unclear. This also is true at the Yucca Mountain project level where numerous contractor groups have been hired to perform engineering and construction tasks. As of November 30, 1992, employees from 24 organizations were working on the project.³³ Multiple levels of management are involved in decision making, and responsibilities are unclear.

³¹ Because of the breadth of its mission and reporting mandate, the NWTRB is not equipped to carry out the detailed review that would be asked of such a geoengineering board.

³² Presentation at the DOE's 90 Percent Design Review, July 19, 1993 (TRW 1993).

³³ More than 1236.7 full-time equivalent contract employees (DOE 1992).

The OCRWM hoped to be able to place a repository in operation by 2010 through very large increases in annual funding. However, these increases have not been requested by the DOE, nor appropriated by Congress. When increased funding seemed likely, or at least plausible, maintaining a large project overhead and infrastructure may have appeared reasonable. However, concern has been expressed during the past year by a number of organizations, including Congress,³⁴ about the high proportion of funding going to program overhead and infrastructure. The Board is concerned that relatively small amounts of funding remain for important scientific and technical activities.

The problem of funding allocation has had an ongoing effect on the program's technical activities. For example, citing lack of funding, the DOE terminated thermal testing in G-Tunnel in 1989 and delayed initiation of underground exploration and testing in 1992. These delays, together with the DOE's attempt to meet overly optimistic program deadlines, resulted in an excavation approach that called for multiple excavation activities from a single portal and a *compressed* schedule for conducting important tests, including tests related to thermal loading. Although the DOE recently has proposed (and the Board supports) changing its excavation approach, funding choices will likely continue to affect site-characterization efforts. For example, recently the DOE cited potential lack of funding, rather than sound technical analysis, as a possible reason to forgo excavation of the Calico Hills unit. And funding choices may affect when important underground thermal testing will be reinitiated, or when the contractor will begin acquisition of another tunnel boring machine.

The Secretary of Energy has recently committed to undertaking a review of the financial aspects of the civilian radioactive waste management program. The Board recommends that such a review include an evaluation of the effects that funding allocation decisions could have on progress in the site-characterization program. To improve financial accountability and free additional money for site work and testing, the Board believes that the DOE should develop a more efficient system for managing the exploratory facility design and construction. Emphasis should be place on improving accountability and on establishing incentives for cost-effective and timely performance of the contractors. A more efficient management structure should allow the DOE to allocate a portion of funding currently going to the project's overhead and infrastructure to the exploration and testing program. Funding allocation decisions should be made in such a way as to ensure that the momentum of the exploration and testing program currently under way at Yucca Mountain is maintained.

³⁴ U.S. Congress, House 1992; U.S. Congress, Senate, 1993; GAO 1993.

Conclusions

1. As many have noted, a high percentage of funds have been allocated to maintain a large overhead and infrastructure. This has left relatively limited amounts for site-exploration and testing activities. The DOE cited insufficient funds as the reason for terminating underground thermal testing in 1989 and for the delay of the design and construction activities for the exploratory facility in 1992. Although underground work has begun, if the DOE does not allocate more funding to the exploration and testing program, the delays will likely continue.

2. Contracting and purchasing practices established by the DOE do not contain incentives for cost-effective and timely performance of contractors.

3. Project management is diffuse, and the decision-making process involves many different contractor organizations, multiple levels of management, and unclear accountability.

Recommendations

1. Consistent with practices in the underground construction industry, the DOE should establish a geoengineering board with four-to-seven members who have expertise in the engineering, construction, and management of large underground projects. Members should be nationally recognized and be selected based on their previous experience serving on similar boards. Such a geoengineering board would meet regularly with Yucca Mountain project management, staff, and contractors to review detailed decisions early on — as they are being made and to provide guidance on improving the management of the design and excavation of the exploratory facility.

2. The DOE should develop a more efficient system for managing the exploratory facility design and construction that contains greater accountability and incentives for cost-effective and timely performance of the contractors.

3. The Secretary of Energy's review of the financial aspects of the civilian radioactive waste management program should include an evaluation of the program's funding allocation decisions. This review should help find ways to maximize the funds that are being made available for scientific studies and to ensure that the momentum of the exploration and testing program under way at Yucca Mountain is maintained.

References

- American Society of Civil Engineers Technical Committee on Contracting Practices of the Underground Technology Research Council. 1991. Avoiding and Resolving Disputes During Construction: Successful Practices and Guidelines. 1991. New York.
- Buscheck, T., D. Wilder and J. Nitao. 1993. Pre-publication report. Large-Scale In Situ Heater Tests for Hydrothermal Characterization at Yucca Mountain. January 1993. Prepared for the American Nuclear Society International High Level Radioactive Waste Management Conference, April 26-30, 1993. Lawrence Livermore National Laboratory.
- DOE. 1988. Site Characterization Plan, Vol. III, Part A. (Modified from SNL 1987). December 1988. Washington, D.C.
- DOE. 1991. Yucca Mountain Site Characterization Project, Title I, Design Summary Report, Vol. 3, Design Drawings. September 3, 1991. Washington, D.C.
- DOE. 1992. OCRWM Contractor FTE by Program Area and Location, handout from joint OCRWM/M&O Program Management Review meeting, December 3, 1992. Las Vegas, Nevada.
- DOE. 1993. Critical Path Network NEWESF. May 20, 1993. Las Vegas, Nevada.
- *Energy Daily.* "Grumbly Takes Stock, Sees Need For Changes." Monday, July 19, 1993, Vol. 21, Nr. 136; p1.
- GAO (General Accounting Office). 1993. Nuclear Waste: Yucca Mountain Project Behind Schedule and Facing Major Scientific Uncertainties. Report to the Chairman, Subcommittee on Clean Air And Nuclear Regulation, Senate Committee on Environment and Public Works, GAO/RCED-93-124. May 1993. p30.
- Gertsch, R. and L. Ozdemir. 1991. *Performance Prediction of Mechanical Excavators in Yucca Mountain Welded Tuffs from Linear Cutter Tests*. Draft report, submitted to Frank Hansen, Sandia National Laboratories. SAND91-7038. Earth Mechanics Institute, Colorado School of Mines, Golden, Colorado.
- National Research Council (National Academy of Sciences). 1974. Better Contracting for Underground Construction. Report of the Committee on Tunneling Technology. 1974. Washington, D.C.
- NWTRB. March 1993. *NWTRB Special Report to Congress and the Secretary of Energy*. March 1993. Washington, D.C.: U.S. Government Printing Office.
- NWTRB. March 25, 1993. Letter to Secretary of Energy Hazel R. O'Leary from Nuclear Waste Technical Review Board Chairman John E. Cantlon. March 25, 1993.
- NWTRB. August 1993. Memorandum to Lake Barrett, Acting Director of OCRWM from Nuclear Waste Technical Review Board Executive Director William Barnard. August 17, 1993.
- OCRWM. 1993. *ESF Changes Under Consideration*. Presentation before the NWTRB by Robert Sandifer, MGDS Development Manager, July 13-14, 1993.

- REECO (Reynolds Electrical and Engineering Company). 1992. 123 Yucca Mountain Project, 1.2.3 Drilling Schedule. May 16, 1992. Las Vegas, Nevada.
- RSN (Raytheon Services Nevada). 1991. *ESF Ramp Gradient*. Presentation before the NWTRB by Bruce Stanley, Lead Mining Engineer, September 18, 1991. Las Vegas, Nevada.
- RSN. 1992. *Exploratory Studies Facility: Revised Title I Construction Cost Estimate*. Report prepared for the Yucca Mountain Site Characterization Project Office. July 1992. Las Vegas, Nevada.
- SNL (Sandia National Laboratories). 1991. Exploratory Studies Facility Alternatives Study: Final Report. SAND 91-0025. September 1991. Albuquerque, N.M.
- Sperry, P. 1993. Letter report to the NWTRB on *DOE 50% Design Review of ESF Design Package 2*, April 23, 1993.
- TRW Environmental Safety Systems, Inc. (OCRWM Management and Operating Contractor). 1993. 90% Design Review - Design Package 2A. July 19, 1993. Las Vegas, Nevada.
- U.S. Congress House. 1992. Conference Report on Making Appropriations for Energy and Water Development for the Fiscal Year Ending September 30, 1993, and for Other Purposes. 102d Cong., 2d Sess., September 15, 1992. H. Rept. 102-866; p80.
- U.S. Congress Senate. 1993. Committee Report on the Energy and Water Development Appropriation Bill, 1994. 103d Cong., 1st Sess., September 1993. S. Rept. 103-000; p128.
- Wilder, D. 1993. Waste Package Environment Thermal Tests. Presentation to the Nuclear Waste Technical Review Board, full Board meeting on Thermal Loading: The Integration of Science and Engineering, July 14, 1993. Official transcripts.
- YMPO (Yucca Mountain Site Characterization Project Office). 1991. Record Memorandum: Risk/Benefit Analysis of Alternative Strategies for Characterizing the Calico Hills Unit at Yucca Mountain, Rev. O. January 1991. Las Vegas, Nevada.
- YMPO. September 1992. Preliminary Test Planning Package for Support of Pre-Title II Design Studies: Planned Exploratory Studies Facility Tests, 91-5 Rev. O. September 1992. Las Vegas, Nevada.
- YMPO. November 1992. Draft Final Report: Integrated Test Evaluation Framework for Prioritizing Tests for the Yucca Mountain Site Characterization Project - Reference Notebook. November 12, 1992. Las Vegas, Nevada.
- 10 CFR 60 (Code of Federal Regulations). 1993. Title 10, *Energy*, Part 60, "Disposal of High-Level Radioactive Wastes in Geologic Repositories."